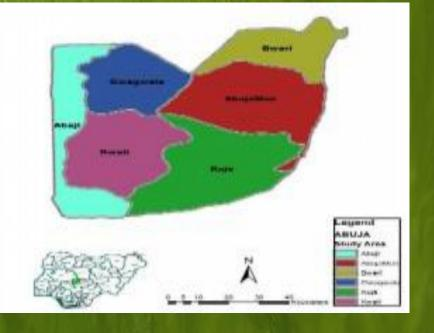
FCT-ACRESAL INTERVENTIONS










Cross section of bidders during the FCT PMU bidding process for Engagement of consultant for the study and design of two gully erosion sites and two Dam

The Terms of Reference (TOR) for engagement of respective Engineering Design and Supervision Firms has been adopted by FCT and TORs have been cleared by the world bank and the contractor has resumed to the site, Study of land reclamation of mining site in Tsuani Gwagwalada area council of FCT has also been awarded.

The study and design of two gully erosion sites, earth dam rehabilitation and construction of earth dam in Zuba, Gwagwalada and Pandagi Abaji Area Councils of FCT are ongoing as the consultants have resumed.

REFORESTATION OF DEPLETED BUGA AND KUJEKWA FOREST

FCT ACReSAL has also completed reforestation activities which delivered planting assorted species of economic tree in 193hectares of depleted Kujekwa and Buga forest Reserves. Reforestation of Kujekwa forest with assorted plantain and Banana seedlings.



ENRICHMENT PLANTING AND FENCING OF 10HA GWAGWA AND USHAFA FOREST PLANTATIONS.





TRACTORIZATION

FCT has also taken delivery of 10 nos tractors to enhance farmers productivity, ensure timeliness in cultivation, support the large landscape restoration activities and improve the livelihood of farmers in FCT.



FCT DISTRIBUTED 80MT OF UREA,80MT OF NPK
15,000KG OF IMPROVED SEEDS OF MAIZE, 6,000
IMPROVED RICE SEEDS, AND 6,000LITRES OF
AGROCHEMICAL TO 201 COOPERATIVES/ CIGS IN 42
COMMUNITIES OF FCT,









SPARK 30C • 27mm f/1.6 1/292s ISO102

SPARK 30C • 27mm f/1.6 1/292s ISO102

LANDSCAPE RESTORATION (FAO)

In line with the principles of TOT, FCT not only cascaded the knowledge gained with other SPMU staff but also engaged with 502 members in 23 communities,12 extension officers and 2 AFR100 (Africa to restore 100milliom hectares). Gearing up for the FAO implementation, FCT have committed a total of 436.5 ha of land for large-scale landscape restoration. The TOR for planting in the communities are be reviewed by the bank



FORMATION OF CIGS

A TOTAL OF 304 CIGS FORMED, 150 HAVE BEEN REGISTERED, OUT OF WHICH 333 CIGS/SIC HAVE RECEIVED TRAINING. 10 CBAS FORMED, 10 **CRFMC FOR COMMUNITY REVOLVING FUND HAVE** ALSO BEEN FORMED



PROVISION OF 42 BOREHOLES IN FCT

FCT has constructed 42Nos. solar powered borehole for communities across the Area Councils of FCT, The construction is 100% completed this has greatly brought joy to the rural communities who has never seen or access portable water before, now there is availability of portable water for domestic use and irrigation purpose to also improve peaceful co-existence, one borehole was provided for the pastoralist community for domestic purposes, water for the livestock and irrigation farming. Locations of the boreholes are as follows;

Pai N 8°54'29", E 6°57'4"

Tekpese N 8°37'33" E 6°52'5 **Others**

Bwari Area Council; Jiwa soho 1, Gofida 1, Zuma 1 Gaba 1, Barangoni 1, Kuduru 1, kuchiko 18. Plant Nursery 1

Kuje Area Council; Buga 3, Kujekwa 3,Gbambo 3 Duda 2, Darika 2,Hunin Gwari 1, 1Huni Gade 1

Karshi Axis 16, Leeka, Angwa Mangoro, Tunga Gade, Tunga Mada, Gukunushi, Angwan kaka, Katusa, Gidakwanu, Alhaji Rugan, Rugan Alhajilabi 2, Rugan Alhaji bawa, Runkun Wahili, gbomada, Munape and Gafaki

PROVISION OF 42 NOS SOLAR POWERED BOREHOLES





Network time is not synchronized Local: Nov 3, 2024 10:26:17 AM GMT+01:00 8°29'1,814"N 7°19'33.406"E Altitude:219.4m Speed:0.0km/h #BUGA Community 11 Index number: 1144

Under farmers led irrigation development (FLID), FCT ACReSAL has drilled 60 numbers tube-wells with supply of solar powered pumping machines at each location for the purpose of irrigation farming in Pukafa/Wako watershed





The Steering and Technical Committees have been established at State levels. The Local Government Implementation Committee, (LGPMC) has also been inaugurated.

FCT organized training for the Site Implementation Committee this is to strengthen the community involvement in the successful implementation of ACReSAL project at community level, the training was to give much understanding of the roles of the committee in ensuring peace in their communities, how to monitor project at community level and keeping of records among the CIGs



FRAINING OF SITE IMPLEMENTATION COMMITTEE IN FCT.

POLICY STRENGTHENING

THE FCT PMU IS WORKING ON REVIEWING FOREST POLICY AND AGRICULTURE POLICY ALREADY CONSULTANTS ARE BEEN ENGAGED.

• FCT PIU HAS ALSO ESTABLISHED HER GIS LABORATORY WHICH WILL ENHANCE DIGITAL MAPPING AND COLLECTION OF ACCURATE DATA, SOME OF THE EQUIPMENT BOUGHT INCLUDES DRONE, TUMBLE MULTIPURPOSE EQUIPMENT, HP STATE OF THE ART PLOTTER, LAPTOPS, DESKTOP, PRINTERS ETC.

FCT GIS LAB WORKSTATION AND SOME EQUIPMENT





LABORATORY FCT-ACRESAL

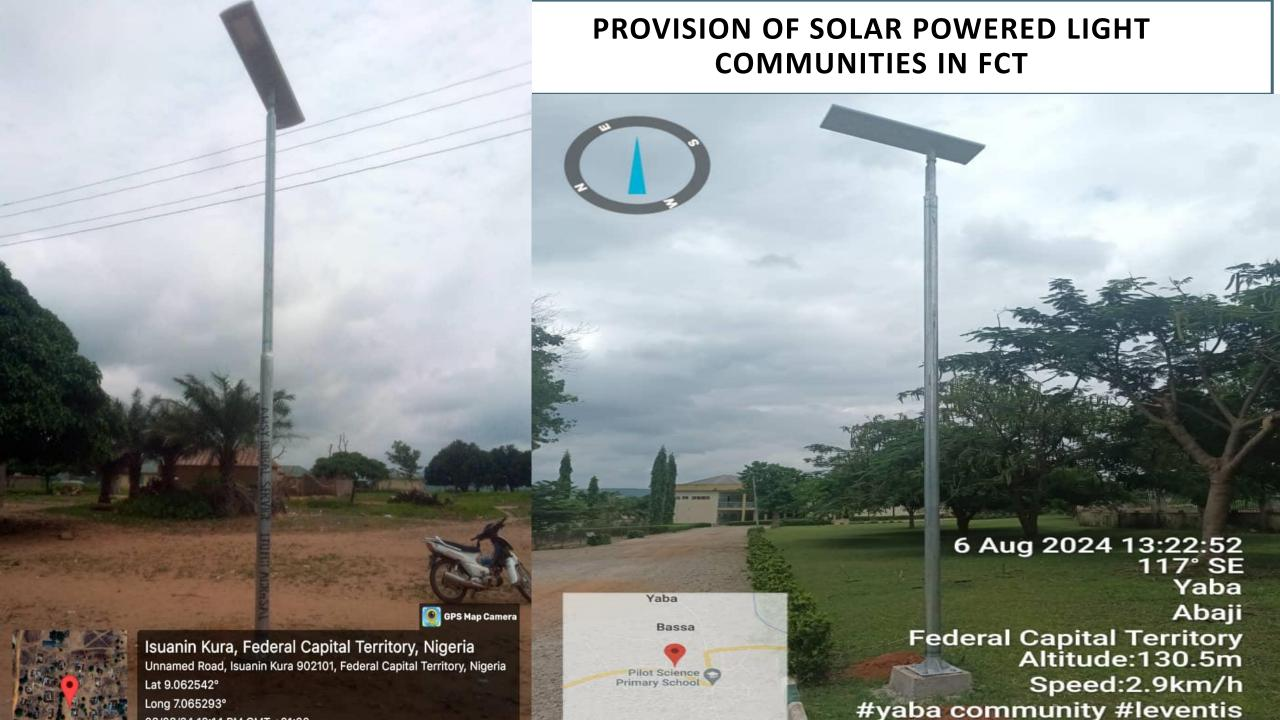


SUB-COMPONENT C2: PROJECT MANAGEMENT FCT PIU TAKES THE DELIVERY OF 3NOS UTILITY VEHICLES TO STRENGTHEN THE MDAS IN FCT AND ENHANCE SERVICE DELIVERY.









PROVISION OF 60NO TUBEWELLS IN SEVEN COMMUNITIES



DISBURSEMENT OF COMMUNITY REVOLVING FUND TO 10 PILOT COMMUNITIES



PROVISION OF A TRUCK, 2 WATER TANKERS TO MDAS AND DISTRIBUTION OF MOTOCYCLES TO FOREST GUARDS IN FCT



THANK YOU FOR LISTENING